### **Publication Draft Local Plan: Focused Consultation**

### 1 Introduction

- 1.1 The Publication Draft Local Plan (April 2014) was published for a six week period of public consultation between Friday 16th May and Friday 27th June 2014. Since then further work has been undertaken to assess the suitability of alternative employment land options within the District. Further, two pieces of evidence that were relied upon in preparing the Publication Draft Local Plan have been published more recently. This consultation therefore covers two areas:
  - Proposed amendments to allocations in the Local Plan
  - An opportunity to make further representations on the Local Plan where it is considered the more recently published pieces of evidence have a bearing on it.

## **2** Proposed Amendments

2.1 The Council is proposing that Land at Stratford Road, Warwick is allocated for employment land and that the employment allocation referred to as E1: Land North of Gallows Hill is removed and that this area is allocated for housing and other uses.. A detailed schedule of the proposed changes is set out in Table 1 below and the area of land to be allocated at Stratford Road is shown in the map extracts section at the end of this document.

# 3 **Updated Evidence**

- 3.1 Since the consultation on the Publication Draft Local Plan, the Council has now published the Joint Strategic Employment Land Study. An updated version of the Strategic Housing Land Availability Assessment (SHLAA) has also been published to include some changes and additional sites which were omitted at the time of the consultation, the specific document is entitled 'SHLAA Amendments July 2014'.
- 3.2 As these pieces of evidence informed the production of the Publication Draft Local Plan but were not available at the time of the consultation, the Council is allowing further representations to be made on the Local Plan where it is considered these pieces of evidence have a bearing. It is intended to include these documents as "submission documents" for the Local Plan. If you feel you wish to amend your representation to the May /

June 2014 consultation in light of these pieces of evidence or you wish to make a new representation, you may do so as part of this consultation.

### 4 Consultation Process and Timetable

- 4.1 The Council is undertaking an additional period of Public Consultation on these changes in accordance with Regulation 19 and 20 of the Town and Country Planning (Local Planning) (England) Regulations 2012. This will run from 31<sup>st</sup> October 2014 to 12<sup>th</sup> December 2014. Representations received will be analysed by the Council and submitted along with those representations made previously. Full details of the consultation process are set out in the Statement of Representations Procedure.
- 4.2 An area of land in the vicinity of Stratford Road, Warwick is also proposed as a preferred option for a Gypsy and Traveller site. The consultation regarding this use is running concurrently with this consultation and your views are sought on both. Please see our separate consultation document and response form for this topic area.

### 5 Other amendments to the Publication Draft Local Plan

5.1 In addition to the above changes, the Council will publish proposed minor amendments to the Publication Draft Local Plan in response to the consultation undertaken in May and June 2014. These will be submitted with the Plan to the Secretary of State and will be formally published at the time of Submission.

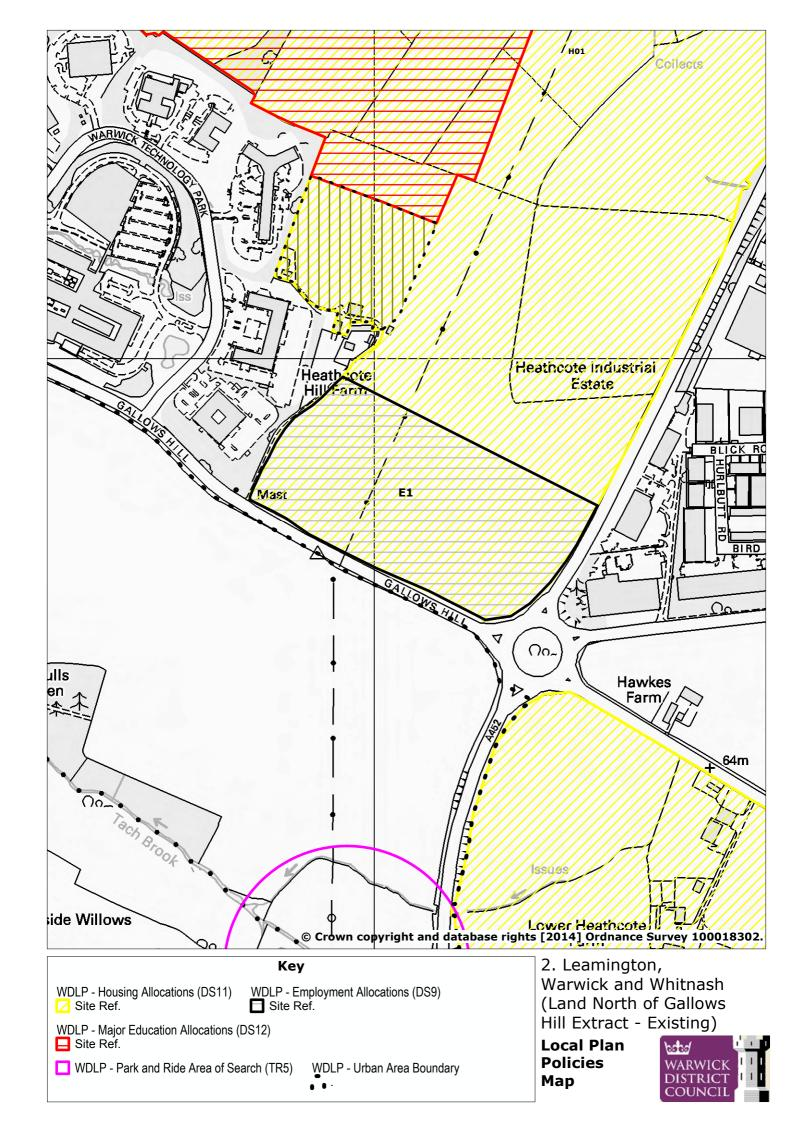
Table 1: Proposed Major Amendment to the Publication Draft Local Plan

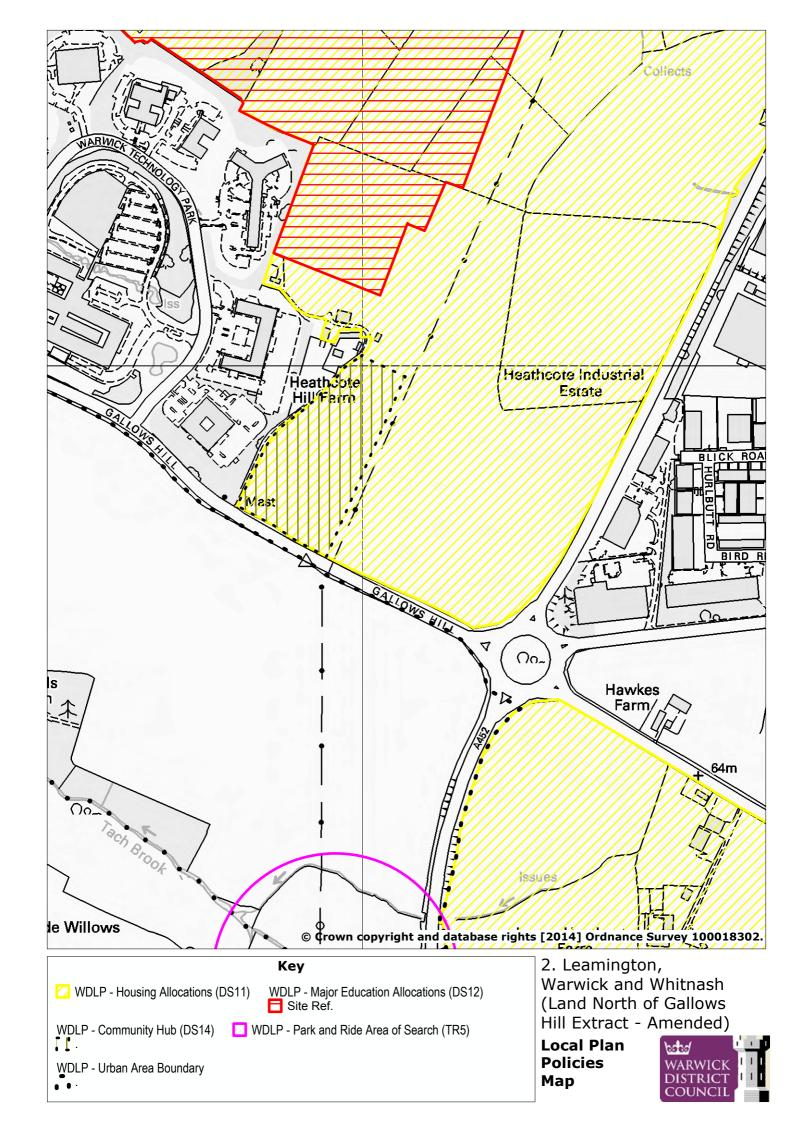
| Reference | Publication<br>Draft Local<br>Plan Page<br>number | Para              | Modification   | Reason  | Source of modifications  |
|-----------|---|-------------------|--|---|--|
| 1         | Pg22  | DS9               | Delete the following:  Ref: E1 Land North of Gallows Hill, Warwick  Size: 8ha  Uses: B1 and B2   | Alternative<br>provision to be<br>provided at Land<br>at Stratford Road | Officer recommendation   |
|           |   |                   | Delete the following: Ref: E3 Opus 40, Birmingham Road, Warwick Size: 3.7 ha Uses: B1  | Site to be reallocated for residential development                      | Officer recommendation based on updated evidence since Publication Draft |
|           |   |                   | Add the following:  Ref: E4 Land at Stratford Road, Warwick Size: 11.7ha Uses: B class   | Alternative employment option   | Representation<br>to Publication<br>Draft and<br>Updated<br>evidence     |
| 2         | Pg24  | DS11<br>Site: H01 | Amend the following in relation to Land West of Europa Way  Number of dwellings: 1190 1300  Area of Employment Land: 8ha Infrastructure requirements and other uses: add "Community Stadium and associated uses" | Employment land<br>to be provided at<br>Stratford Road                  | Officer<br>Recommendation  |

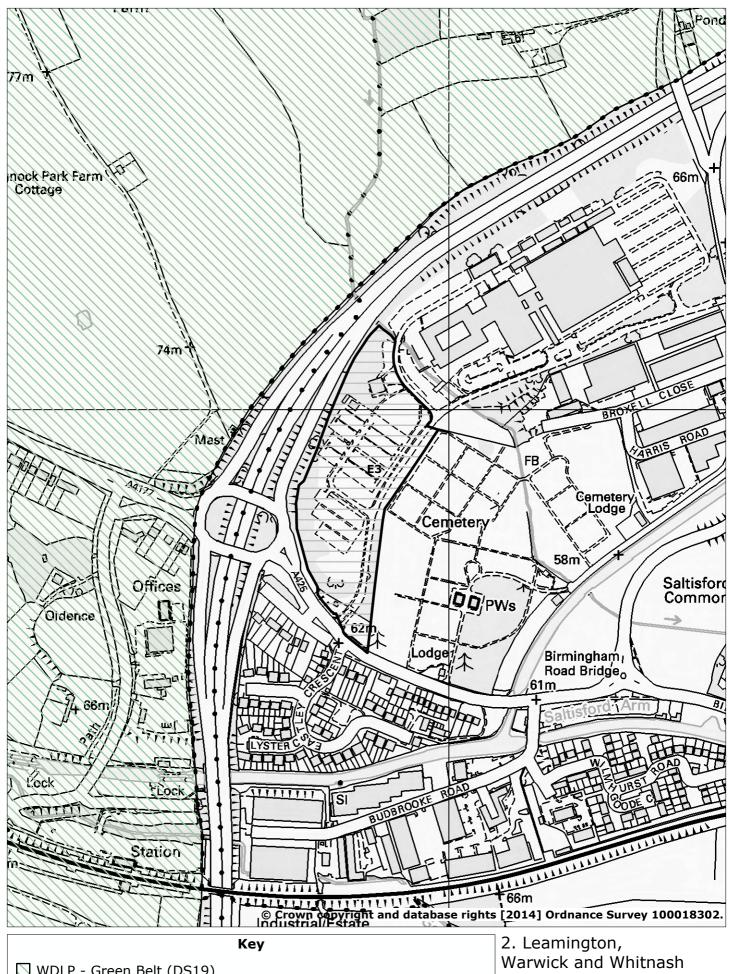
| Reference | Publication<br>Draft Local<br>Plan Page<br>number | Para   | Modification  | Reason  | Source of modifications                |
|-----------|---|--|---|---|--|
| 3         | Pg 29   | D14  | Amend to read "Allocation of Land for a Community Stadium and associated uses" Remove reference to:  • Local retail facilities  • A community meeting place  • A medical centre | To reflect proposed changes (NB: these uses will still be required on the site, but not in a specificed location) | Officer<br>Recommendation              |
| 4         | Pg24  | DS11<br>New site                                 | Add new site under Urban Brownfield:<br>H39 - Opus 40, Birmingham, Warwick<br>Number of Dwellings: 100  | Employment land<br>to be provided at<br>Stratford Road  | Officer<br>Recommendation              |
| 5         |   | Policies Map: 2 Leamington, Warwick and Whitnash | Remove employment allocation E1 at Land<br>North of Gallows Hill (see following map<br>extract)   | To reflect proposed changes   | See above<br>Officer<br>Recommendation |
| 6         |   | Policies Map: 2 Leamington, Warwick and Whitnash | Amend Housing Allocation H01 Land West of Europa Way  | To reflect proposed changes   | See above<br>Officer<br>Recommendation |

| Reference | Publication<br>Draft Local<br>Plan Page<br>number | Para   | Modification   | Reason                      | Source of modifications                |
|-----------|---|--|--|-----------------------------|--|
| 7         |   | Policies Map: 2 Leamington, Warwick and Whitnash | Alter Community Hub allocation within site H01 and rename as "Sports stadium and associated facilities". | To reflect proposed changes | See above<br>Officer<br>Recommendation |
| 8         |   | Policies Map: 2 Leamington, Warwick and Whitnash | Amend ED1 to include additional area for education to the south of the existing boundary.                | To reflect proposed changes | See above<br>Officer<br>Recommendation |
| 9         |   | Policies Map: 2 Leamington, Warwick and Whitnash | Remove employment allocation E3 Opus 40,<br>Birmingham Road, Warwick (see following<br>map extract)      | To reflect proposed changes | See above<br>Officer<br>Recommendation |
| 10        |   | Policies Map: 2 Leamington, Warwick and Whitnash | Include new Housing Allocation: H39 - Opus 40, Birmingham Road, Warwick                                  | To reflect proposed changes | See above<br>Officer<br>Recommendation |

| Reference | Publication<br>Draft Local<br>Plan Page<br>number | Para   | Modification  | Reason             | Source of modifications                |
|-----------|---|--|---|--------------------|--|
| 11        |   | Policies Map: 2 Leamington, Warwick and Whitnash | Include new Employment Allocation: Land at Stratford Road (see following map extract) | To reflect changes | See above<br>Officer<br>Recommendation |
| 12        |   | Policies Map: 2 Leamington, Warwick and Whitnash | Amend Urban Area Boundary to include Land<br>Stratford Road                           | To reflect changes | See above<br>Officer<br>Recommendation |







NDLP - Green Belt (DS19)

WDLP - Employment Allocations (DS9)

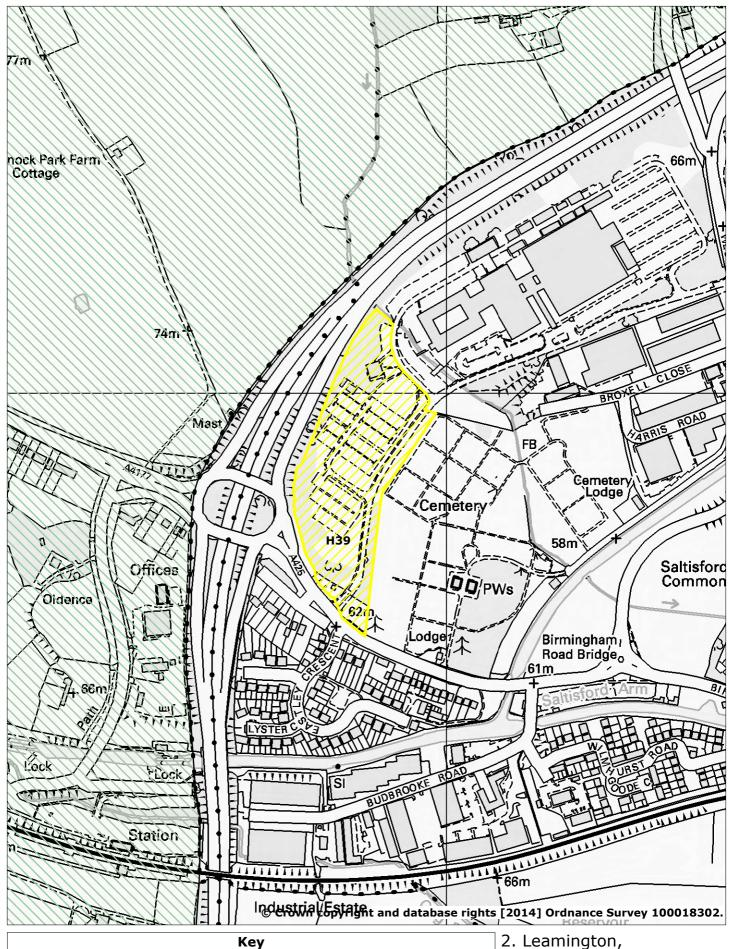
WDLP - Urban Area Boundary

• •

(Opus 40, Birmingham Road Extract - Existing)

**Local Plan Policies** Map





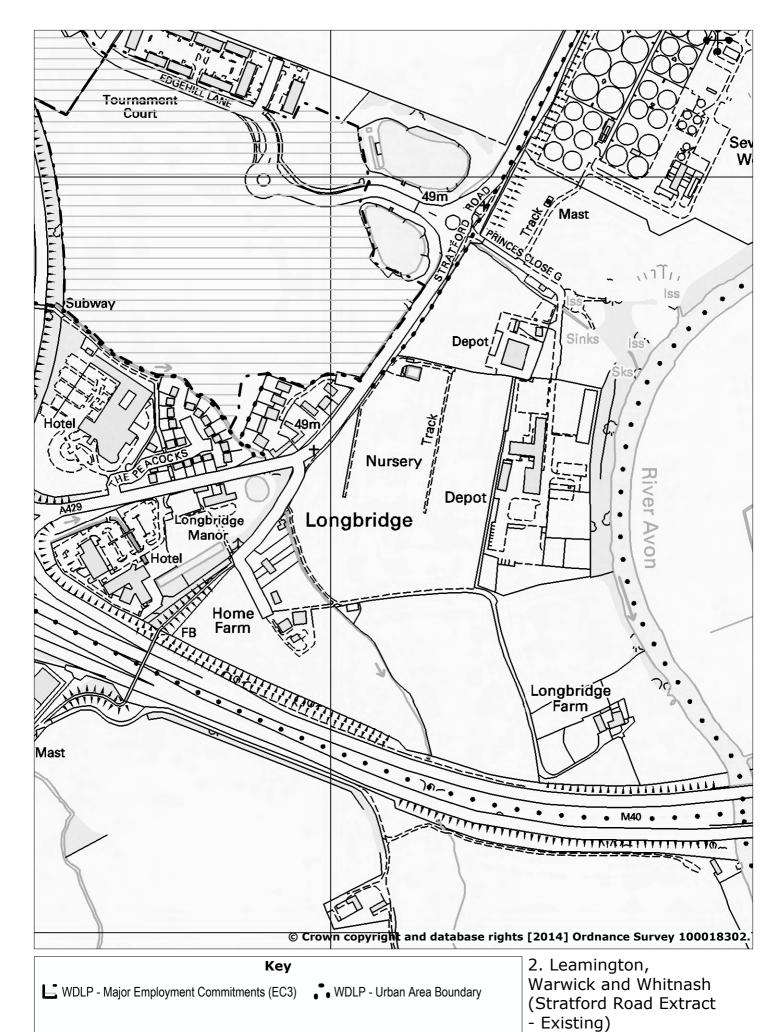
WDLP - Housing Allocations (DS11) Site Ref.

WDLP - Urban Area Boundary

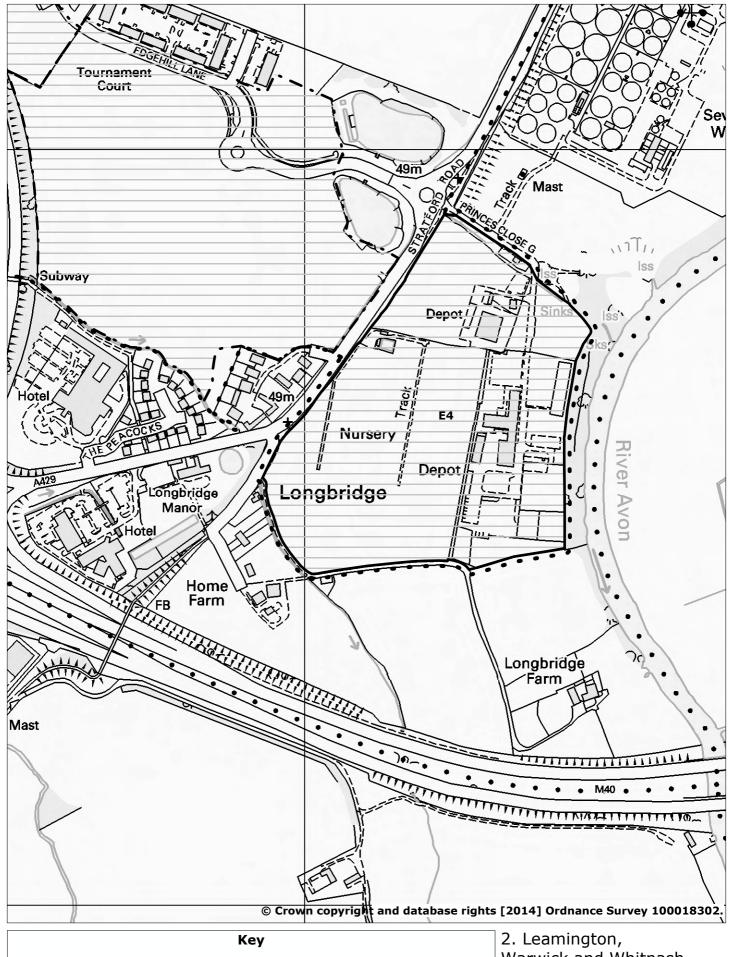
2. Leamington, Warwick and Whitnash (Opus 40, Birmingham Road Extract -

Local Plan Policies Map





Local Plan Policies Map WARWICK DISTRICT COUNCIL



WDLP - Employment Allocations (DS9) Site Ref

WDLP - Major Employment Commitments (EC3)

WDLP - Urban Area Boundary

2. Leamington,
Warwick and Whitnash
(Stratford Road Extract

- Amended)
Local Plan

Policies
Map

