# Planning Committee: 03 February 2015



Application No: <u>W 14 / 1743</u>

Registration Date: 16/12/14Town/Parish Council:HattonExpiry Date: 10/02/15Case Officer:Helena Obremski01926 456531 Helena.Obremski@warwickdc.gov.uk

Hatton Country World, Dark Lane, Hatton, Warwick, CV35 8XA

Formation of earth mound incorporating steps, platform, and 2no. tubes to provide an outdoor slide facility (52m x 78m long x 12.5m high) after removal of existing maze FOR Hatton Country World

-----

This application is being presented to Committee as there have been more than 5 letters of support for the application and it is recommended for refusal.

## **RECOMMENDATION**

Planning Committee are recommended to refuse planning permission.

### **DETAILS OF THE DEVELOPMENT**

The proposal involves the removal of the existing maze and construct a grassy mound 52 metres wide x 78 metres long x 12.5 metres high incorporating steps, platform decking and two tubes to provide an outdoor slide attraction.

### THE SITE AND ITS LOCATION

Hatton Country World is a visitor attraction comprising a farm park and shopping village located in the open countryside on the east side of Dark Lane. The site is located entirely within the Green Belt.

It forms an 11 acre site, made up of separate areas, including the open land which lies around the main group of buildings, the original brick and tile farm buildings of Georges Farm currently used to accommodate a range of craft and retail until and the steel framed former farm building adjacent to the silo which is occupied by a range of uses.

The proposed development will be located between the original farm buildings and steel framed building and will replace the existing maze.

### **PLANNING HISTORY**

Hatton Country World has evolved and grown in size since the original temporary planning permission was granted in 1982. It now includes over 40 units, some of which operate as craft outlets, shops, a farm shop, restaurant and farm park.

Following growing concerns about the activities taking place at Hatton Country World, particularly over the level of shopping and growth of overall visitor numbers, the Council produced Supplementary Planning Guidance which was adopted in 2000. The purpose of the Guidance was to set out the Council's policy in respect of the site, whilst recognising the needs of Hatton Country World to be able to continue to trade and develop as market conditions changed.

Prior to the Guidance being adopted, there had been 20 planning applications, 13 of which had been approved, 3 refused and 4 withdrawn. Since 2000 there have been the following applications:

- W/00/1143 application granted for the retention of existing buildings to Area 2; use of buildings for A1 (retail), A3 (restaurant and ancillary soft play area), and garden centre.
- W/00/1144 application granted for the retention of existing buildings to Area 1; use of buildings for A1 (retail), A3 (restaurant and ancillary soft play area), and garden centre.
- W/00/1145 application granted for the retention of car parks and farm park, landscaping / moulding, construction of underground BBQ storage contain and timber bridge.
- W/09/0187 application granted for the erection of extensions to the existing indoor play barn, restaurant and retail area; the erection of a covered walkway; the erection of a covered pergola; the erection of a canopy; the demolition of buildings /structures; the formation of a car park; the change of use from car park to restricted retail; landscaping to site.
- W/09/1055 application granted for the erection of two signs.

The applications granted in 2000 enabled the site be regularized and the Supplementary Planning Guidance provides a way forward for development at the site, whilst ensuring that current Local Plan policies and the National Planning Policy Framework are followed.

# **RELEVANT POLICIES**

- National Planning Policy Framework
- SSP8 Hatton Country World (Warwick District Local Plan 1996 2011)

Future Use and Development of Hatton Country World - Supplementary Planning

• Guidance (2000)

## **SUMMARY OF REPRESENTATIONS**

## Hatton Parish Council: No objection.

**WCC Ecology** - Recommend that the works are carried out outside of the nesting bird season (April - September). The proposed mound is close to an existing hedgerow and therefore an appropriate buffer should be put in place to ensure the development does not impact on the root protection zone of the hedgerow. Also recommend a bat and bird note be attached to any approval granted.

## WCC Highways - No objection

**Public Response:** 179 comments of support have been received on the basis that the proposal will serve as an outdoor recreational facility and that there will be no detrimental impact on the Green Belt. 1 comment of objection has been received on grounds that the proposal will result in a building site.

# **ASSESSMENT**

The main issues relevant to the consideration of this application are as follows:

- Whether the proposal constitutes appropriate development in the Green Belt, and if not, whether there are very special circumstances to outweigh the harm by reason of inappropriateness and harm to openness.
- Health and Wellbeing

## Green Belt

Policy SSP8 of the adopted Warwick District Local Plan (1996 - 2011) provides a framework for new development at Hatton Country World. The policy emphasises the importance of developing the site in a manner which recognises the very sensitive nature of the site and clarifies that all proposals must be assessed against all other relevant policies. The policy specifically states that any new building at Hatton Country World would be classed as inappropriate development within the Green Belt.

Furthermore, the Supplementary Planning Guidance (SPG) for Hatton Country World states that the LPA should seek to prevent any further built development on the site. The SPG identifies that Hatton Country World should be supported, provided that it operates within the framework of all relevant local and national policies and seeks to conserve the natural environment, landscape and countryside.

Paragraph 87 of the NPPF states that inappropriate development is, by definition, harmful to the Green belt and should not be approved except in very special circumstances. Para 88 goes onto add that substantial weight is given to any harm to the Green Belt and that very special circumstances will not exist unless the potential harm to the Green Belt by reason of inappropriateness, and any other harm, is clearly outweighed by other considerations.

Para 89 of the NPPF states that the construction of new buildings is inappropriate development in the Green Belt. It goes on to set out exceptions to this. The agent has made the case that the proposal falls within the exception which relates to the limited infilling or the partial or complete redevelopment of previously developed sites which would not have a greater impact on the openness of the Green Belt and the purpose of including land within it than the existing development. However, I am of the view that given the sheer size of the proposal, there is no doubt that it would have a greater impact on openness compared to the existing maze. Furthermore, the NPPF defines 'previously developed land' as land which is or was occupied by a permanent structure. Given that this has not been the case, I am of the view that the application site is not previously developed land and therefore this exception is not applicable and the proposal constitutes inappropriate development in the Green Belt. The

same argument applies against the exception relating to appropriate facilities for outdoor recreation.

The agent also suggests that the mound could fall within the exception to inappropriate development contained under para 90 of the NPPF. This states that engineering operations are not inappropriate provided they preserve the openness of the Green Belt. I am of the view that the mound, platform, steps and tubes taken as a while amount to a building (defined as any structure or erection) rather than an engineering operation. In addition, due to the size, bulk and mass of the proposal it is not possible to agree that it would preserve the openness of the Green Belt.

I am therefore of the view that the proposal would be inappropriate development in the Green Belt which would be harmful by definition and by reason of harm to openness due to the size of the proposal and its siting in an open part of the site.

The applicant has submitted a case which they consider to constitute very special circumstances which outweigh the harm to the Green Belt:

## The need for development

The agent suggests that falling visitor numbers present a need for a new attraction in order to boost visitors and prevent Hatton Country World from closing. The agent has provided two graphs to show visitor numbers between 2002 and 2014. One graph shows visitor numbers taken just from the month of August between 2002 and 2014 and shows a relatively consistent fall in numbers over this period. It is notable that the general downward trend shown on this graph has not been countered by approvals of planning permission for developments to enhance the facilities. It is considered that a focus on one month alone does not provide a good overview of the situation.

The other graph showing total visitor numbers (retail and farm park) between 2002 and 2014 shows a decline in visitors to the retail area but notably does not show a decline in the number of visitors to the farm park for at least the last four years. The graph indicates that visitor numbers to the farm village (where the proposed slide will be located) have remained relatively consistent for a number of years. It is also noted that the visitor numbers to the farm park are approximately the same as they were in 2002. It is therefore considered that a need for the development has not been demonstrated.

The agent also states that the proposed slide will play a vital role in the future sustainability and success of the site which provides employment and benefits for the wider economy. As discussed, there has been no evidence provided to show that visitor numbers to the farm park are declining or that the proposed slide would in fact increase visitor numbers.

### There are no alternative sites for the proposed development

This cannot be considered as a special circumstance and this does not outweigh the harm to the Green Belt which the proposed development would cause.

# *NPPF supports growth of rural economies (paragraph 28)*

The NPPF does state that there should be support of rural economies to create jobs and take a positive approach to sustainable development. However, the NPPF also specifically identifies that during the decision making process, specific policies in the Framework indicate that development should be restricted and highlights Green Belt land as an example of this. Therefore, this cannot outweigh the harm to the Green Belt. Inappropriate development in the Green Belt is not considered to be sustainable development under the NPPF.

## Other LPAs across the UK support similar development within the Green Belt

The examples provided have been noted, but each application must be assessed individually and on its merits.

## Health and Wellbeing

N/A.

# **CONCLUSION**

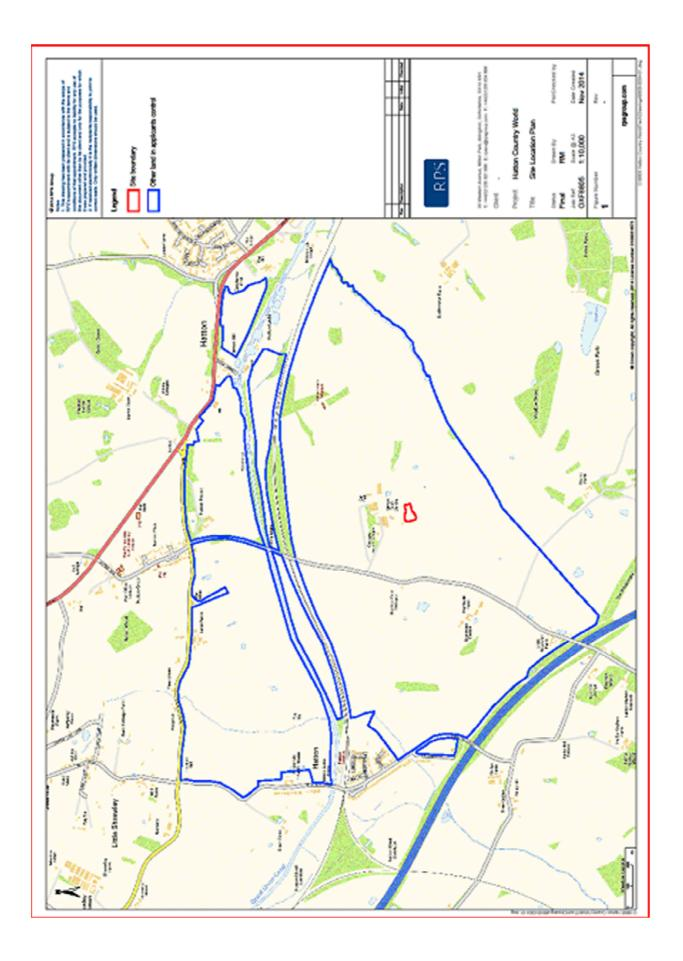
In conclusion, the proposed development will represent inappropriate development harmful by definition and by reason of harm to openness. In my opinion no very special circumstances have been provided which could be considered to outweigh the harm to the Green Belt identified and therefore the application is contrary to the aforementioned policies and the NPPF and should be refused.

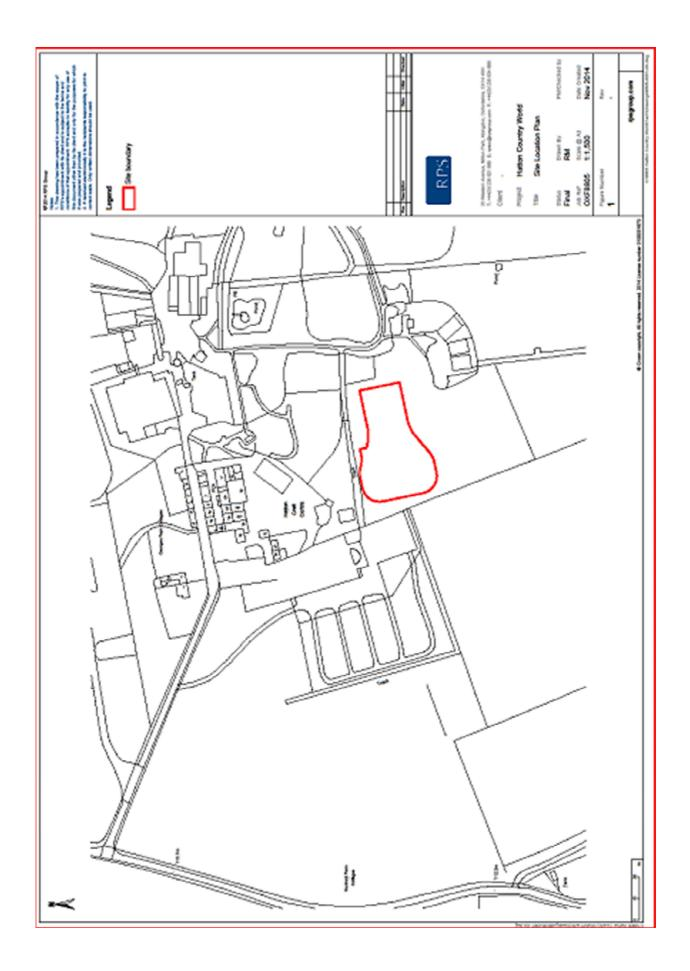
## **REFUSAL REASONS**

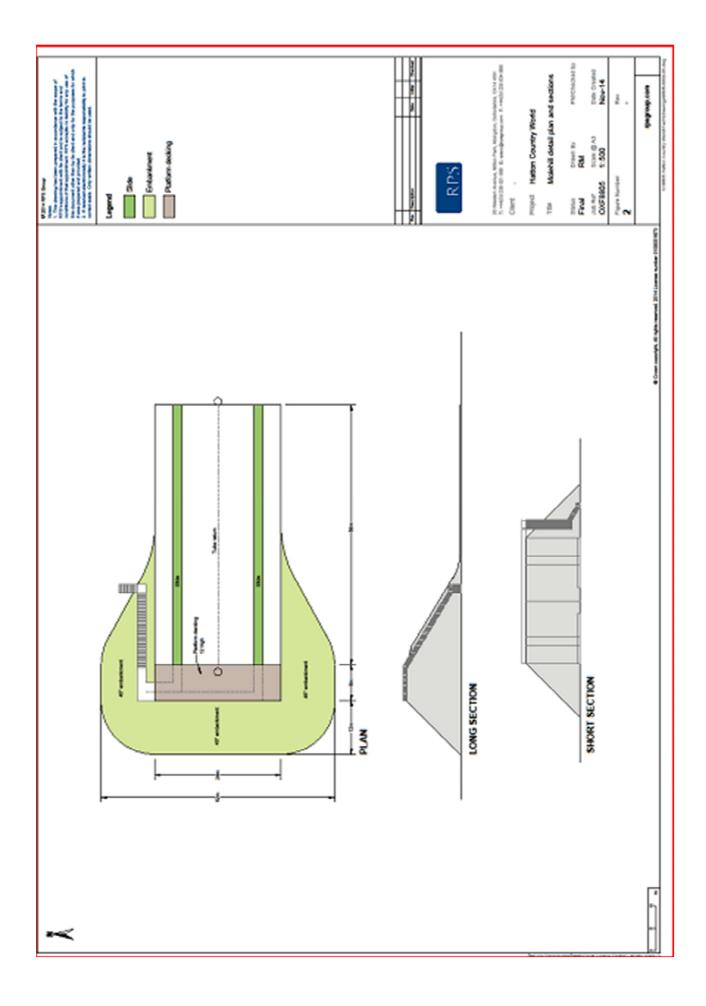
1 The National Planning Policy Framework states that inappropriate development in the Green Belt is harmful by definition and should not be approved except in very special circumstances. Very special circumstances will not exist unless the potential harm to the Green Belt by reason of inappropriateness, and any other harm, is clearly outweighed by other considerations. The National Planning Policy Framework identifies that LPAs should regard the construction of new buildings as inappropriate in the Green Belt.

Hatton Country World is located within the Green Belt. In the opinion of the Local Planning Authority, the proposed mound, platform, steps and tubes taken as a whole are considered to constitute a building which is considered to be inappropriate development in the Green Belt, which is harmful by definition and by reason of harm to openness due to the size, bulk and mass of the structure. The proposed development does not fall within any of the exceptions to inappropriate development listed in the NPPF and no very special circumstances have been submitted which would outweigh the harm to the Green Belt

The development is thereby considered to be contrary to the NPPF.







Item 6 / Page 8